

Demographic and Income Profile

Carlisle Village, OH Carlisle Village, OH (3912168) Geography: Place Warren County GIS Department

Summary	Cen	sus 2010		2016		202	
Population		4,915		5,198		5,46	
Households		1,866		1,988		2,09	
Families		1,430		1,533		1,60	
Average Household Size		2.60		2.59		2.	
Owner Occupied Housing Units		1,483		1,516		1,5	
Renter Occupied Housing Units		383		472		5	
Median Age		40.5		42.5		44	
Trends: 2016 - 2021 Annual Rate		Area		State		Nation	
Population		1.01%		0.24%		0.84	
Households		1.07%		0.30%		0.79	
Families		0.93%		0.15%		0.72	
Owner HHs		0.95%		0.24%		0.7	
Median Household Income		1.68%		2.30%		1.89	
			20	16	20	21	
Households by Income			Number	Percent	Number	Perce	
<\$15,000			161	8.1%	175	8.3	
\$15,000 - \$24,999			196	9.9%	200	9.	
\$25,000 - \$34,999			199	10.0%	217	10.3	
\$35,000 - \$49,999			364	18.3%	265	12.	
\$50,000 - \$74,999			476	23.9%	498	23.	
\$75,000 - \$99,999			271	13.6%	341	16.	
\$100,000 - \$149,999			248	12.5%	310	14.	
\$150,000 - \$199,999			45	2.3%	58	2.	
\$200,000+			28	1.4%	34	1.	
Median Household Income			\$52,529		\$57,104		
Average Household Income			\$63,113		\$68,874		
Per Capita Income			\$24,129		\$26,421		
	Census 20	10		16		21	
Population by Age	Number	Percent	Number	Percent	Number	Perc	
0 - 4	286	5.8%	292	5.6%	287	5.	
5 - 9	324	6.6%	307	5.9%	321	5.	
10 - 14	369	7.5%	340	6.5%	350	6.	
15 - 19	323	6.6%	324	6.2%	335	6.	
20 - 24	248	5.0%	273	5.3%	251	4.	
25 - 34	501	10.2%	579	11.1%	583	10.	
35 - 44	731	14.9%	663	12.8%	655	12.	
45 - 54	700	14.2%	729	14.0%	772	14.	
55 - 64	692	14.1%	743	14.3%	769	14.	
65 - 74	449	9.1%	565	10.9%	668	12.	
75 - 84	235	4.8%	290	5.6%	360	6.	
	57	1.2%	92	1.8%	113	2.	
85+	37			2016		2021	
85+		10	20	16			
	Census 20					Perc	
Race and Ethnicity	Census 20 Number	Percent	Number	Percent	Number		
Race and Ethnicity White Alone	Census 20 Number 4,831	Percent 98.3%	Number 5,087	Percent 97.9%	Number 5,325	Perc 97.	
Race and Ethnicity White Alone Black Alone	Census 20 Number 4,831 21	Percent 98.3% 0.4%	Number 5,087 24	Percent 97.9% 0.5%	Number 5,325 32	97. 0.	
Race and Ethnicity White Alone Black Alone American Indian Alone	Census 20 Number 4,831 21 3	Percent 98.3% 0.4% 0.1%	Number 5,087 24 11	Percent 97.9% 0.5% 0.2%	Number 5,325 32 12	97. 0. 0.	
Race and Ethnicity White Alone Black Alone American Indian Alone Asian Alone	Census 20 Number 4,831 21 3 7	Percent 98.3% 0.4% 0.1% 0.1%	Number 5,087 24 11 10	Percent 97.9% 0.5% 0.2% 0.2%	Number 5,325 32 12 13	97. 0. 0. 0.	
Race and Ethnicity White Alone Black Alone American Indian Alone Asian Alone Pacific Islander Alone	Census 20 Number 4,831 21 3 7	Percent 98.3% 0.4% 0.1% 0.1%	Number 5,087 24 11 10	Percent 97.9% 0.5% 0.2% 0.2% 0.0%	Number 5,325 32 12 13	97. 0. 0. 0.	
Race and Ethnicity White Alone Black Alone American Indian Alone Asian Alone	Census 20 Number 4,831 21 3 7	Percent 98.3% 0.4% 0.1% 0.1%	Number 5,087 24 11 10	Percent 97.9% 0.5% 0.2% 0.2%	Number 5,325 32 12 13	97. 0. 0. 0.	
Race and Ethnicity White Alone Black Alone American Indian Alone Asian Alone Pacific Islander Alone Some Other Race Alone	Census 20 Number 4,831 21 3 7 0	Percent 98.3% 0.4% 0.1% 0.1% 0.0%	Number 5,087 24 11 10 0	Percent 97.9% 0.5% 0.2% 0.2% 0.0% 0.3%	Number 5,325 32 12 13 0	97. 0. 0. 0. 0.	

February 16, 2017

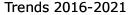
©2016 Esri Page 1 of 2

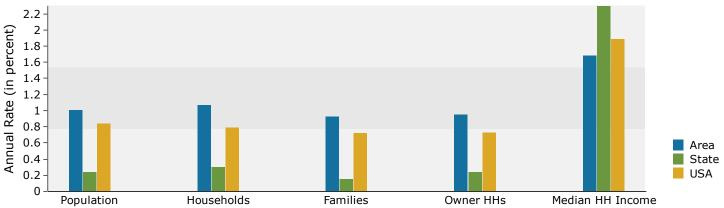
Source: U.S. Census Bureau, Census 2010 Summary File 1. Esri forecasts for 2016 and 2021.



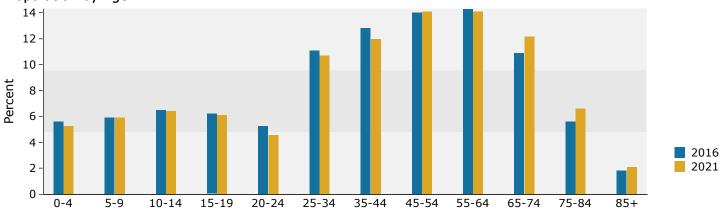
Demographic and Income Profile

Carlisle Village, OH Carlisle Village, OH (3912168) Geography: Place Warren County GIS Department

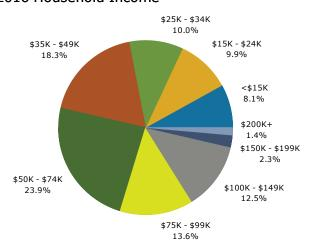





Population by Age



2016 Household Income



2016 Population by Race



2016 Percent Hispanic Origin: 1.2%

Source: U.S. Census Bureau, Census 2010 Summary File 1. Esri forecasts for 2016 and 2021.

©2016 Esri Page 2 of 2