

Demographic and Income Profile

Middletown City, OH Middletown City, OH (3949840) Geography: Place Warren County GIS Department

Summary	<u> </u>	nsus 2010		2016		2021	
Summary Population	Cer	48,694		49,211		50,236	
Households		20,238		20,325		20,674	
Families		12,505		12,438		12,544	
Average Household Size		2.38		2.40		2.41	
Owner Occupied Housing Units		10,900		10,409		10,554	
Renter Occupied Housing Units		9,338		9,916		10,120	
Median Age		38.2		39.1		39.3	
Trends: 2016 - 2021 Annual Rate		Area		State		National	
Population		0.41%		0.24%		0.84%	
Households		0.34%		0.30%		0.79%	
Families		0.17%		0.15%		0.72%	
Owner HHs		0.28%		0.24%		0.73%	
Median Household Income		0.58%		2.30%		1.89%	
		010070	2016		2021		
Households by Income			Number	Percent	Number	Percent	
<\$15,000			3,686	18.1%	3,856	18.7%	
\$15,000 - \$24,999			2,807	13.8%	2,699	13.1%	
\$25,000 - \$34,999			2,839	14.0%	3,063	14.8%	
\$35,000 - \$49,999			3,211	15.8%	2,164	10.5%	
\$50,000 - \$74,999			3,549	17.5%	3,860	18.7%	
\$75,000 - \$99,999			1,967	9.7%	2,249	10.9%	
\$100,000 - \$149,999			1,632	8.0%	1,998	9.7%	
\$150,000 - \$199,999			349	1.7%	453	2.2%	
\$200,000+			286	1.4%	332	1.6%	
Median Household Income			\$37,959		\$39,074		
Average Household Income			\$50,784		\$55,149		
Per Capita Income			\$21,118		\$22,838		
	Census 20	Census 2010		2016		2021	
Population by Age	Number	Percent	Number	Percent	Number	Percent	
0 - 4	3,662	7.5%	3,453	7.0%	3,485	6.9%	
5 - 9	3,197	6.6%	3,224	6.6%	3,252	6.5%	
10 - 14	3,063	6.3%	2,945	6.0%	3,135	6.2%	
15 - 19	3,108	6.4%	2,893	5.9%	2,823	5.6%	
20 - 24	3,184	6.5%	3,239	6.6%	3,028	6.0%	
25 - 34	6,331	13.0%	6,487	13.2%	6,772	13.5%	
35 - 44	5,703	11.7%	5,651	11.5%	5,878	11.7%	
45 - 54	7,226	14.8%	6,366	12.9%	5,743	11.4%	
55 - 64	5,986	12.3%	6,746	13.7%	6,768	13.5%	
65 - 74	3,597	7.4%	4,527	9.2%	5,398	10.7%	
75 - 84	2,605	5.3%	2,594	5.3%	2,836	5.6%	
85+	1,032	2.1%	1,085	2.2%	1,116	2.2%	
	Census 2010			2016		2021	
Race and Ethnicity	Number	Percent	Number	Percent	Number	Percent	
White Alone	40,545	83.3%	40,132	81.6%	39,928	79.5%	
Black Alone	5,691	11.7%	6,163	12.5%	6,836	13.6%	
American Indian Alone	105	0.2%	109	0.2%	110	0.2%	
Asian Alone	232	0.5%	280	0.6%	344	0.7%	
Pacific Islander Alone	23	0.0%	25	0.1%	27	0.1%	
Some Other Race Alone	767	1.6%	918	1.9%	1,096	2.2%	
Two or More Races	1,331	2.7%	1,584	3.2%	1,896	3.8%	
Llianania Origin (Arry Dr)	1 0 2 0	2.00/	2.210		7 717	E 40/	
Hispanic Origin (Any Race)	1,838	3.8%	2,216	4.5%	2,717	5.4%	
Data Note: Income is expressed in current dollars.							

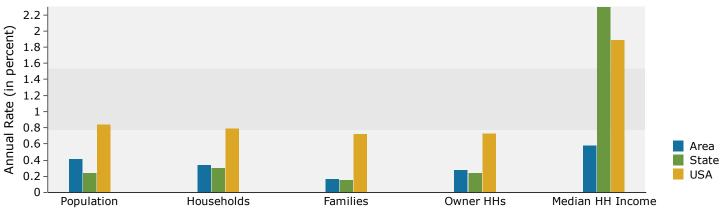
Source: U.S. Census Bureau, Census 2010 Summary File 1. Esri forecasts for 2016 and 2021.

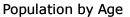


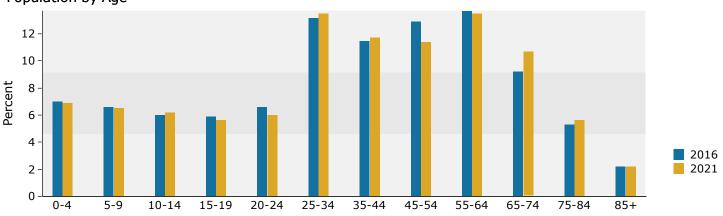
Demographic and Income Profile

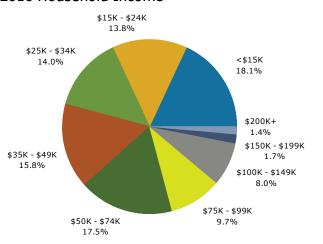
Middletown City, OH Middletown City, OH (3949840) Geography: Place Warren County GIS Department





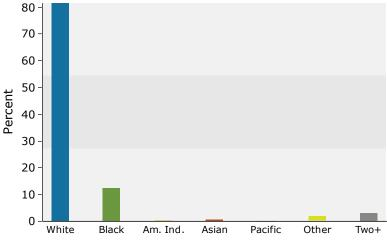






2016 Household Income

2016 Population by Race



²⁰¹⁶ Percent Hispanic Origin: 4.5%