

Demographic and Income Profile

Wayne township, OH Wayne township, OH (3916582306) Geography: County Subdivision Warren County GIS Department

Summary	Cer	nsus 2010		2016		
Population		8,180		8,672		
Households		3,123		3,325		
Families		2,329		2,447		
Average Household Size		2.59		2.58		
Owner Occupied Housing Units		2,469		2,528		
Renter Occupied Housing Units		654		797		
Median Age		42.6		44.4		
Trends: 2016 - 2021 Annual Rate		Area		State		Nat
Population		1.07%		0.24%		C
Households		1.08%		0.30%		C
Families		0.94%		0.15%		C
Owner HHs		0.98%		0.24%		C
Median Household Income		3.51%		2.30%		1
			20	16	20	21
Households by Income			Number	Percent	Number	Pe
<\$15,000			221	6.6%	212	
\$15,000 - \$24,999			312	9.4%	302	
\$25,000 - \$24,999 \$25,000 - \$34,999			211	6.3%	228	
\$35,000 - \$34,999 \$35,000 - \$49,999			477	14.3%	282	
\$50,000 - \$49,999 \$50,000 - \$74,999			625	18.8%	633	1
\$50,000 - \$74,999 \$75,000 - \$99,999			557	16.8%	620	1
. , , ,			576	17.3%	733	2
\$100,000 - \$149,999 \$150,000 - \$100,000					307	
\$150,000 - \$199,999			203	6.1%		
\$200,000+			143	4.3%	192	
Median Household Income			\$65,559		\$77,918	
Average Household Income			\$81,410		\$93,726	
Per Capita Income			\$31,453		\$36,190	
	Census 20	10		16		21
Population by Age	Number	Percent	Number	Percent	Number	P
0 - 4	440	5.4%	443	5.1%	439	
5 - 9	507	6.2%	497	5.7%	506	
10 - 14	605	7.4%	580	6.7%	580	
15 - 19	589	7.2%	540	6.2%	563	
20 - 24	372	4.5%	461	5.3%	391	
25 - 34	729	8.9%	863	10.0%	978	1
35 - 44	1,148	14.0%	1,023	11.8%	1,042	1
45 - 54	1,432	17.5%	1,385	16.0%	1,293	1
55 - 64	1,157	14.1%	1,387	16.0%	1,483	1
65 - 74	640	7.8%	866	10.0%		1
75 - 84	399	4.9%	444	5.1%	1,152 508	_
85+	162	2.0%	183	2.1%	210	~~1
Dana and Ethnisita	Census 20			016		21
Race and Ethnicity	Number	Percent	Number	Percent	Number	Pe
White Alone	7,969	97.4%	8,403	96.9%	8,806	ç
Black Alone	31	0.4%	38	0.4%	50	
	19	0.2%	22	0.3%	24	
American Indian Alone	26	0.3%	37	0.4%	49	
Asian Alone		0.0%	3	0.0%	3	
	3				50	
Asian Alone		0.4%	39	0.4%	50	
Asian Alone Pacific Islander Alone	3		39 130	0.4% 1.5%	163	
Asian Alone Pacific Islander Alone Some Other Race Alone	3 29	0.4%				

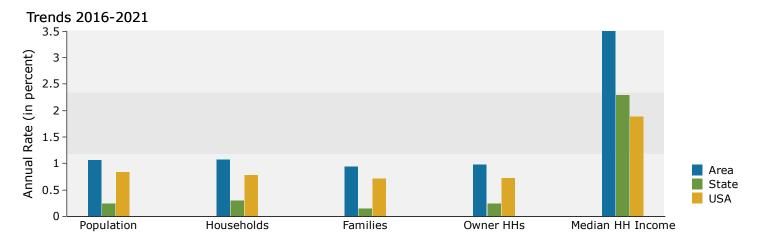
February 16, 2017

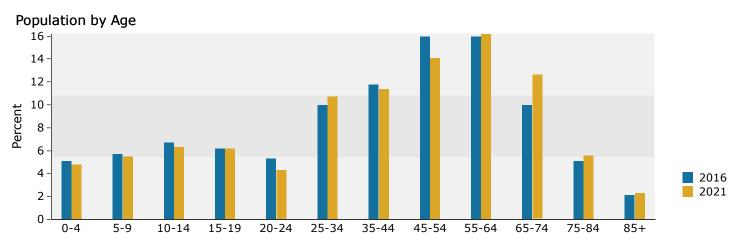
©2016 Esri Page 1 of 2



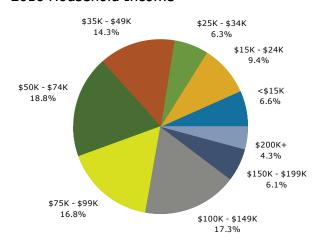
Demographic and Income Profile

Wayne township, OH Wayne township, OH (3916582306) Geography: County Subdivision Warren County GIS Department





2016 Household Income



2016 Population by Race



2016 Percent Hispanic Origin: 1.6%

Source: U.S. Census Bureau, Census 2010 Summary File 1. Esri forecasts for 2016 and 2021.

©2016 Esri Page 2 of 2